Planning Development Management Committee

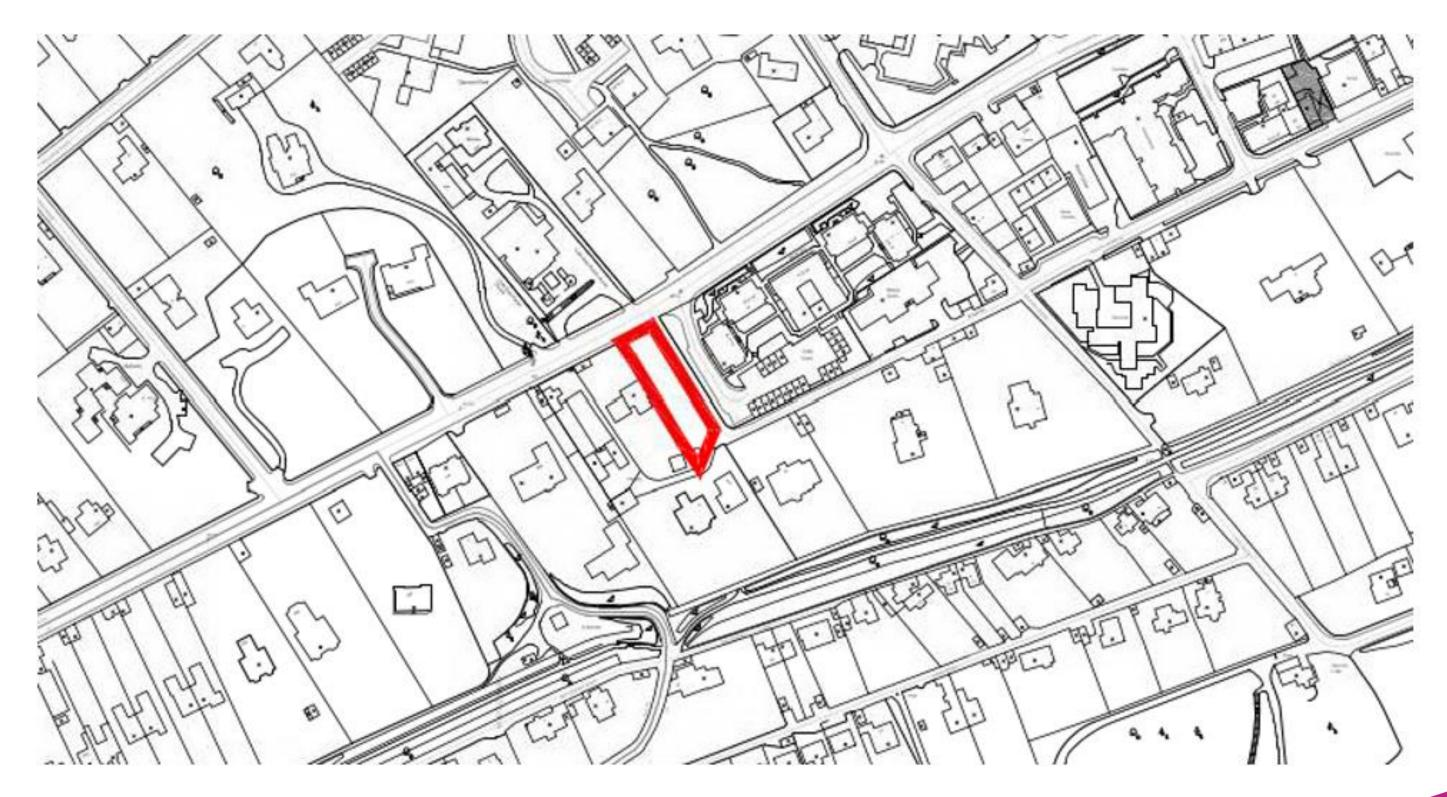
Erection of 2no. dwelling houses with associated works

19 South Avenue, Cults

220584/DPP



Location Plan



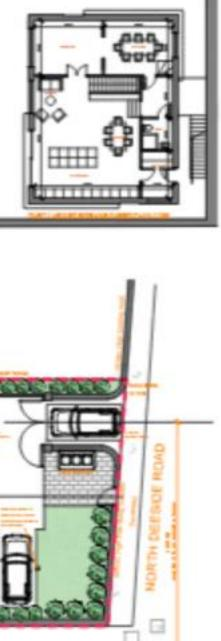
Aerial Photo

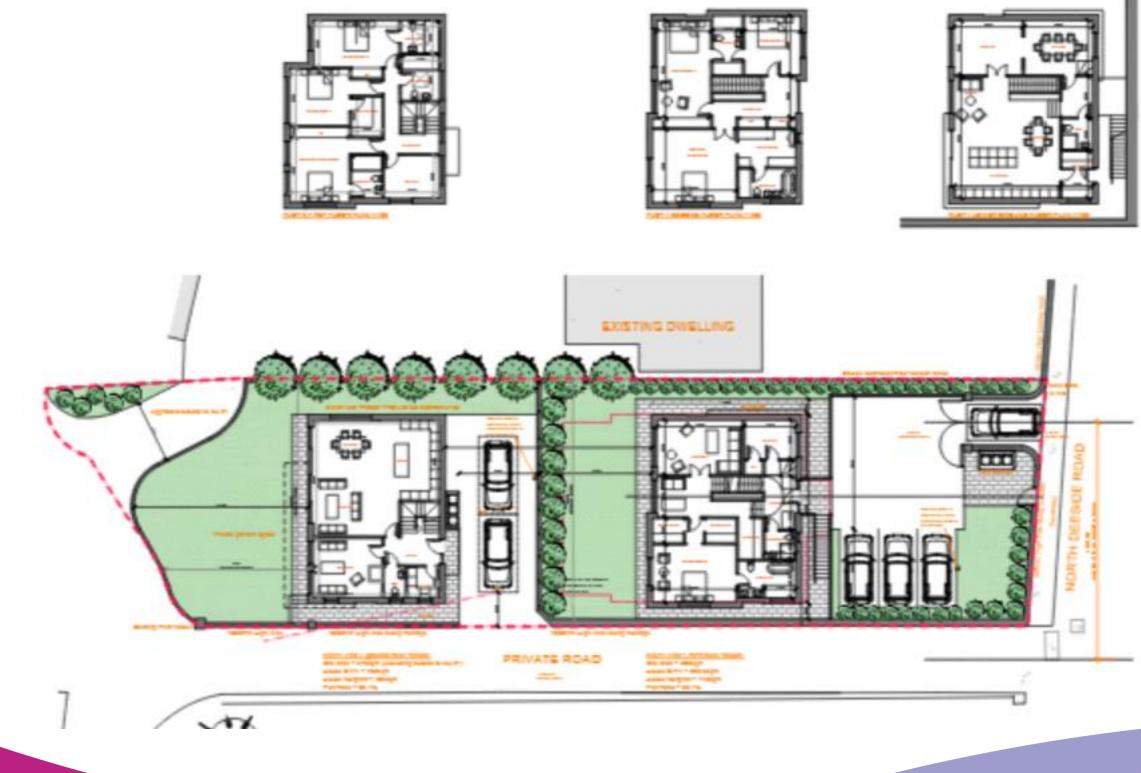


Proposed site layout and floorplans







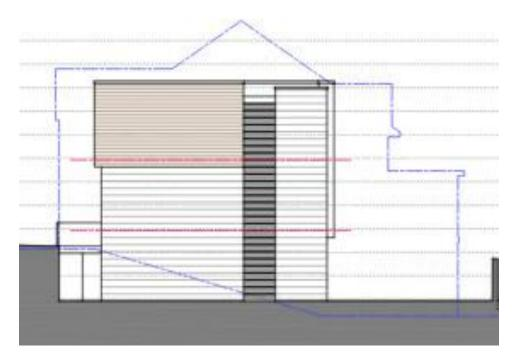


Proposed elevations Plot 1

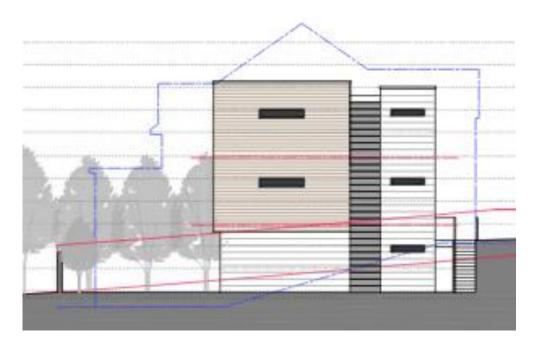




North



South



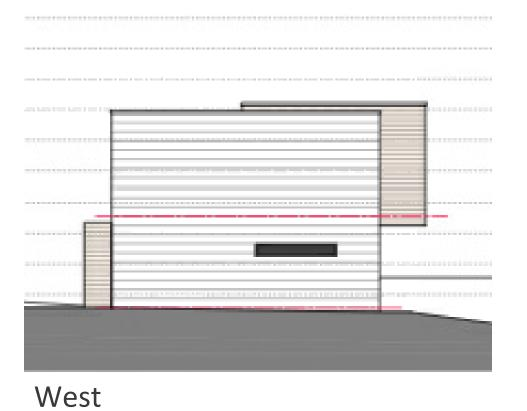
East

West

Proposed elevations Plot 2



North



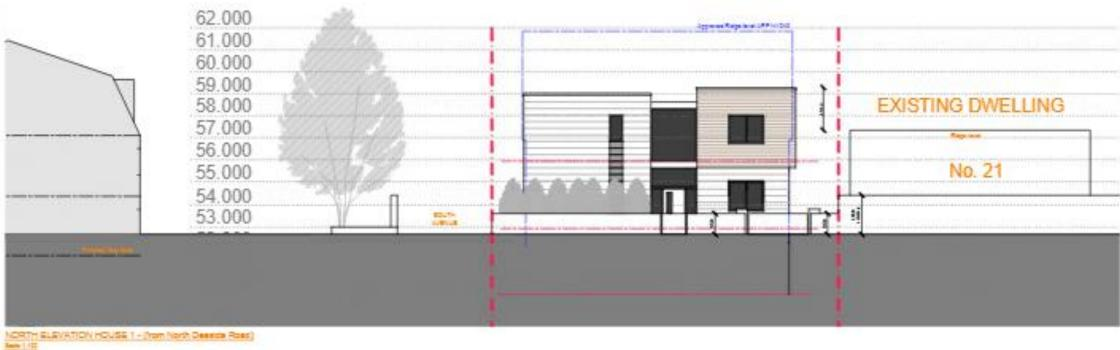


South



East

Elevation/section from North Deeside Road





Elevations/section from South Avenue



AST ELEVATION (Non South Avenue)

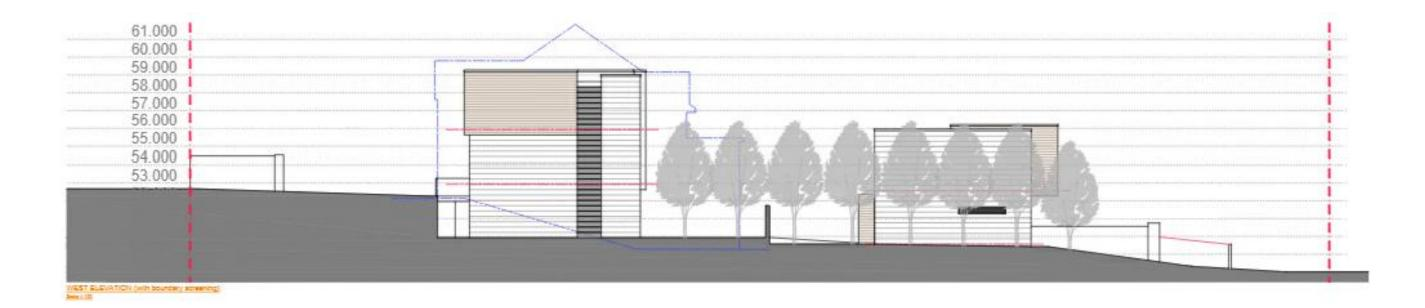


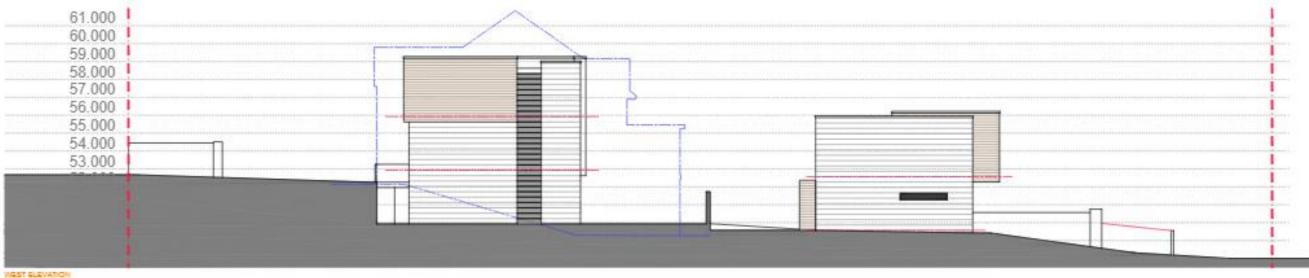
EAST ELEVATION Bate 1 10



ING SECTION

Elevations/ Sections from 21 South Avenue





WEST ELEVATION Amilia

View along North Deeside Road



Application site and view along North Deeside Road





